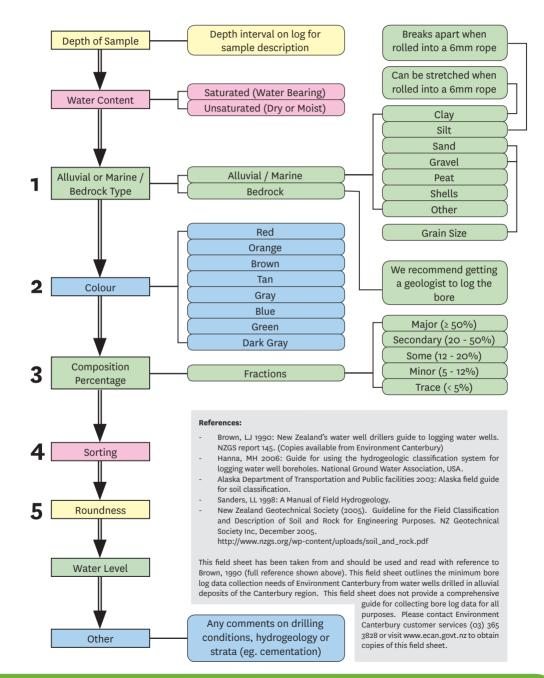
Everything is connected

()



()

DRILLERS WELL LOGGING FIELD GUIDE FOR CANTERBURY: FLOWCHART



۲

۲

BOULDERS (>200 mm)

200

6

180

170

09

150

120 130 140 COBBLES (60 - 200 mm)

2

09

50

40

30

20

2

G

N

()

STEP .

Everything is connected



DRILLERS WELL LOGGING FIELD GUIDE FOR CANTERBURY: UNCONSOLIDATED SEDIMENT DESCRIPTION (ALLUVIAL & MARINE)

Gravel (Fine)

(2 - 6 mm)


Cobbles

(60 - 200 mm)

PARTICLE SIZE DIAGRAMS

Sand (Coarse)

(0.6 - 2 mm)



۲

Gravel (Medium) (6 - 20 mm)

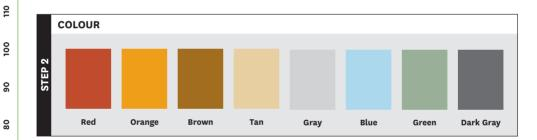
> Boulders (>200 mm)

Sand (Medium) (0.2 - 0.6 mm)

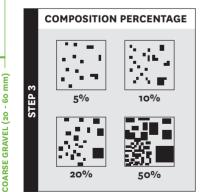


Gravel (Coarse) (20 - 60 mm)

۲




SORTING



MEDIUM GRAVEL (6 - 20 mm)

FINE GRAVEL (2 - 6 mm) SAND (< 2 mm)



Sub-rounded



Well-rounded

۲

Angular